

GOVERNMENT OF ANDHRA PRADESH

GVWV & VSWS DEPARTMENT

Vijayawada

Andhra Pradesh Caste Survey 2024

User manual for enrolment of Citizens who are not Registered in the HH mapping of GSWS Department

Version 1

February 2024

TABLE OF CONTENTS

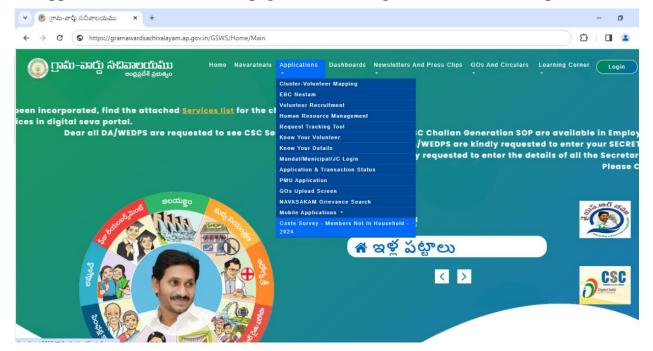
1.	Flow of application	3
2.	Annexure -1: Detailed Caste Survey Questionnaire	7

1. Flow of application

- The following application form is only for the citizens to submit the caste survey 2024 who are not registered in the HH mapping of GSWS.
- Citizen can access the following portal to fill their caste survey 2024 form,

https://gramawardsachivalayam.ap.gov.in/GSWS/Home/Main

• Select the option 'Caste survey- Members not in the household 2024" under Applications tab on the home page after accessing the mentioned above portal.



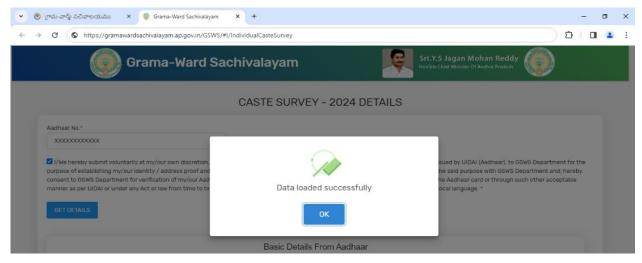
• Click the "Get Details" button after entering the Aadhar number of the citizen and check the declaration box for Aadhar authentication.

Gra	ama-Ward Sachivalayam	Srl.Y.S Jagan Mohan Reddy	
	CASTE SURVEY - 20	024 DETAILS	
purpose of establishing my/our iden consent to GSWS Department for ve	ntity / address proof and voluntarily give my/our consent for verification p	idhaar/electronic Aadhaar xml as issued by UIDAI (Aadhaar), to GSWS Department for the process as per the instructions for the said purpose with GSWS Department and: hereby Response (QR) code embedded in the Aadhaar card or through such other acceptable manner een explained to me/us in local language. *	

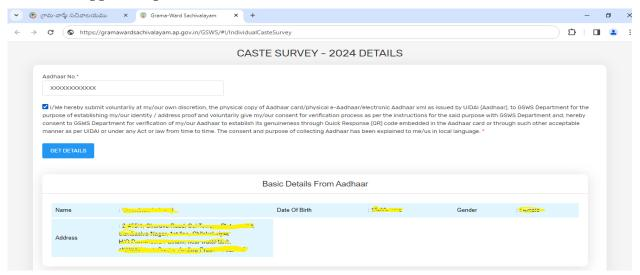
- Citizen will receive the OTP to their Aadhar Registered mobile number.
- Enter the OTP and click on the verify OTP.
- Once click on the verify OTP button and click OK button for acceptance and proceed to the cate survey form.

👻 🧑 గ్రామ-వార్తు నచిపాలయము 🗙 🌻 Grama-Ward Sachivalayam 🗙 🕂	- 0 ×
$\label{eq:constraint} \leftarrow \ \ \Rightarrow \ \ {\bf C} \ \ {\bf (o)} \ \ {\rm https://gramawardsachivalayam.ap.gov.in/GSWS/#!/IndividualCasteSurvey}$	D 🖬 🛎 🗄
Grama-Ward Are you sure want to Ver	administration of the first information of the state of the state of the
0 Ve, c	OK Cancel
Aadhaar No.* VERIPY OTP	
purpose of establishing my/our identity / address proof and voluntarily give my/our conser	ard/physical =-Aadhaar/electronic Aadhaarxml as issued by UIDAI (Aadhaar). to GSWS Department for the it for verification process as per the instructions for the said purpose with GSWS Department and: hereby is through Ouck Response (GR) code embedded in the Aadhaar card or through such other acceptable manner ng Aadhaar has been explained to me/us in local language. *-

• A dialog box appear with "Data loaded Successfully" then click on the OK.



• Name, Date of birth, Gender and address of the citizen will appear as shown below details appear as per the Aadhar records.



- Citizens should choose the correct details from the drop-down for all questions provided.
- Detailed questionnaires and their dropdown menu is described in Annexure-1.

గ్రామ-వార్డు సచివాలయము 🛛 🗴 🍥 Grama-Ward Sachivalaya	m × +		-	٥	
C S https://gramawardsachivalayam.ap.gov.in/GSV	VS/#!/IndividualCasteSurvey	<u>ت</u>			
	Survey Details to Fill				
Permanent Address:*					
District name:*	Mandal/ Municipality/ Municipal Corporation name:*	Panchayat name:*			
Select	Select	Select			
Secretariat:*	Habitation name:*	Ward number:"			
Select	✓Select	Select V			
Door number:*	Street name:*	Pin:*			
Please Enter Door number	Please Enter Street name	Please Enter Pin			
Mobile number:*					
Please Enter Mobile Number					
Ration Card number:	Type of house:*	Access to toilet facility:*			
Please Enter Ration Card number	Select	Select V			
Access to clean drinking water:*	Access to cooking gas:*				
Select	✓Select				
Marital Status:*	Religion:*				I
Select	Select	•			l

Ration Card number:	Type of house:*	Access to toilet facility:*	
Please Enter Ration Card number	Select	 ✓Select 	~
		*	
Access to clean drinking water:*	Access to cooking gas:*		
Select	✓Select	~	
Marital Status:*	Religion:"		
Select	✓Select	~	
Caste:*	Sub Caste:*	Educational Qualification:*	
Select	✓Select	←Select	~
Professional Activity:"			
Category:*	Sector.*		
Select	✓Select	~	
Extent of agricultural land owned	d by Individual:* Extent of residential land own	ed by Individual:*	
Select	✓Select	*	
2elect	Select	•	

• Check the declaration after completing the all questions and then click submit.

Select	✓Select	~		
	Dec	claration		
I declared that information related to my family given above is true to my knowledge and no member of the family is counted elsewhere. *				
SUBMIT				

• A dialog box will appear that their details are submitted successfully.

→ C (● https://gramawardsachivalayam.ap.gov.in/GSWS/ Grama-Ward Sa		Dirl.Y.S Jagan Mohan Reddy
	CASTE SURVEY - 2024 DETAILS	
Aadhaar No." X0000000000X I J/We hereby submit voluntarily at my/our own discretion, purpose of establishing my/our identity / address proof and consent to GSWS Department for verification of my/our Aad manner as per UIDAI or under any Act or law from time to the GET DETAILS	Your AP caste survey 2024 details submitted successfully	sued by UIDAI (Aadhaar), to GSWS Department for the he said purpose with GSWS Department and; hereby he Aadhaar card or through such other acceptable ocal language. "

S. No	Question	Instructions
1	Permanent Address details	
	o District Name	Select the district from the drop-down
	 Mandal /Municipality name 	Select the available option from drop-down
	 Panchayat name 	Select the available option from drop-down
	 Secretariat 	Select the available option from drop-down
	\circ Habitation name	Select the available option from drop-down
	\circ Ward number	Select the available option from drop-down
	 Door number of the citizen 	Type the door number at the provided space
	 Street name 	Type the street name at the provided space
	• Pincode	Type pin code at provided space
	\circ Mobile number	Type mobile number at provided space
2	Ration card number	Type ration card number at provided space and it is not mandatory
3	Type of house	Select from the following options in drop- down Pure gudise, Daba illu, Duplex house, Flat in apartment, Penkutillu, Reku illu
4	Access of toilet facility	Select from the following options in drop- down Individual Sanitary Latrine (ISL), Public Toilet, Open defecation
5	Access to clear drinking water	Select from the following options in drop- down Municipal/Panchayat Tap, Public Tap, Borewell/Well, Public Borewell, Packaged water, water purifier
6	Cooking gas type	Select from the following options in drop- down LPG/Gas, Kerosene, Firewood, Gobar gas/bio fuels , Others (specify)
7	Marital status	Select from the following options in drop- down Married, Unmarried, Widow, Separated, Divorced
8	Religion	Select from the following options in drop- down Hindu, Islam, Christian, Sikh, Buddhist, Jain, Other Religion, No Religion
9	Caste	Select from the following options in drop- down OC, BC, SC, ST, No caste, others (beda jangam/ budaga jangam, piramalai kallar(Thevar), Yalava)
10	Sub caste	Select from the available options in drop-

2. Annexure -1: Detailed Caste Survey Questionnaire

S. No	Question	Instructions
		down
11	Educational qualification	Select from the following options in drop- down illiterate, class 1 to 9, SSC, Intermediate, Diploma, Engineering, Commerce in degree, arts in degree, others in degree, MBBS, Law (BL), P.G, PhD, Others
12	Professional activity	Select from the following options in drop- down.
		Student, Unemployeed
		Government Job -Regular employee, Pensioner, Contract employee, Out sourced employee, Daily wage employee, Others
		Private Job in Organized hospitality sector, health sector, Architecture & Engineering sectors, Consultation sector, Banking sector, Manufacturing sector
		Private Job in unorganized sector: handicrafts and handlooms, Manufacturing sector, Labourer sector, others
		Self Employed: Farmer, Shop Keeper, electrician, plumber, other construction related services, others.
		Elected representative: Minister, MLA, MLC, ZP Chairman, MPP, Sarpanch, MPTC, ZPTC, Ward councillors, Municipal chairman. Ward members, Others
		Others
13	Extent of agricultural land owned by individual	Select from the following options in drop- down Zero cents (No land), 0-50 cents2, 50 cents to 1 acre, 1 acre to 1.5 acre, 1.5 acre to 2 acre, 2 acre to 2.5 acre, 2.5 acre to 3 acre, 3 acre to 4 acre, 4 acre to 5 acre, More than 5 acre
14	Extent of Residential land owned by individual	Select from the following options in drop- down Zero, 0 to 5 cents, 5 to 10 cents, 10 cents to 15 cents, 15 cents to 20 cents, more than 20 cents